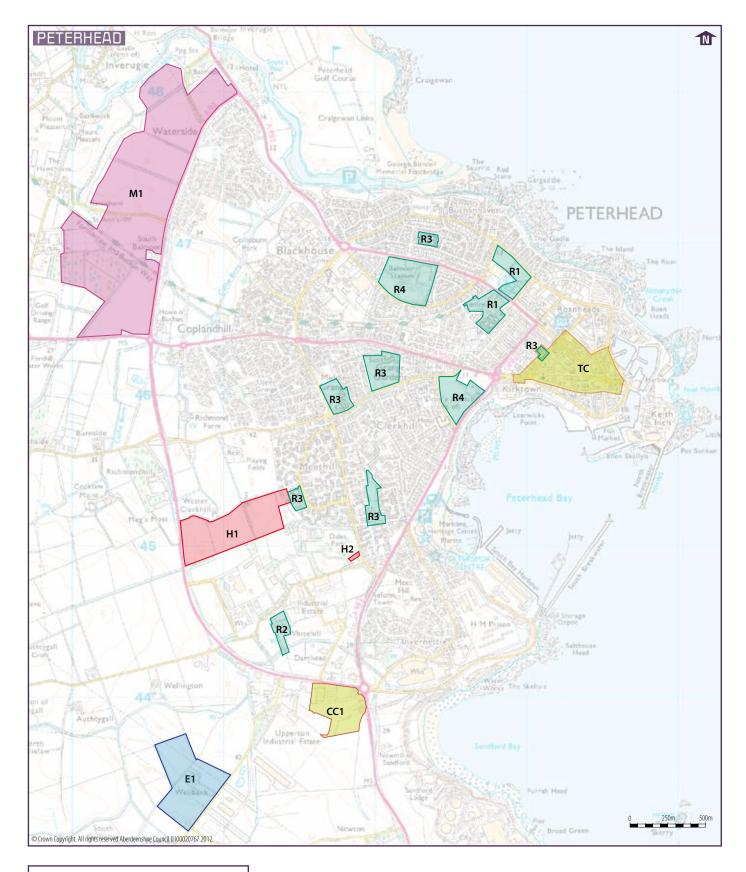


## Kow

	ney		wixed use development areas	
	Housing market rural area boundary (Policies 3 & 10)		Immediate new housing areas (Policy 5)	
	Area safeguarded for minerals (Policy 3)		Housing areas after 2016 (Policy 5)	
	Area of search for minerals (Policy 14)		Reserve housing land after 2016	
	Coastal zone (Policy 4)		Employment land allocation (Policy 1)	
	Green belt (Policy 4)		Strategic employment land reserve (Policy 1)	
	Designed landscape (Policy 13)		Land reserved for community use (Policy 8)	
	Regeneration priority area (Policies 1 & 10)		Retail Centres (Policy 2)	
			Settlements within strategic growth area	
For detailed site boundaries see the settlement statements published separately				



## Key

Mixed use development areas Immediate new housing areas (Policy 5)

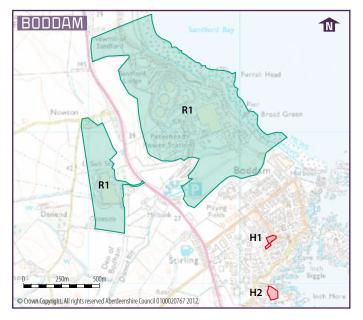
Housing areas after 2016 (Policy 5)

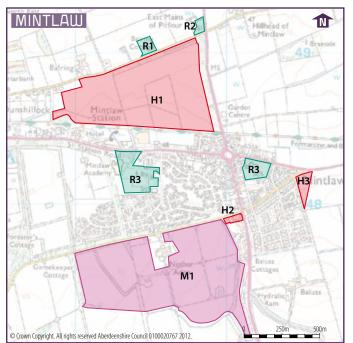
Employment land allocation (Policy 1)

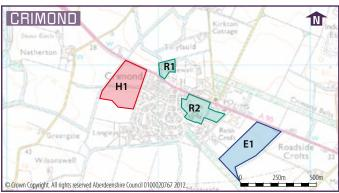
Land reserved for community use (Policy 8)

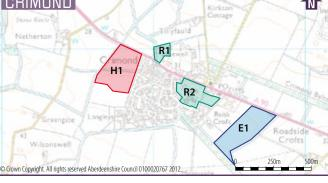
Retail Centres (Policy 2)

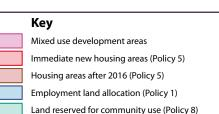
For more detailed site boundaries see the settlement statements published separately.



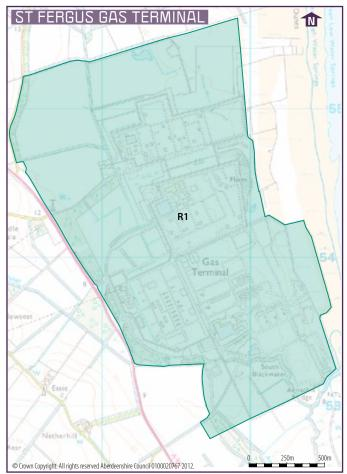


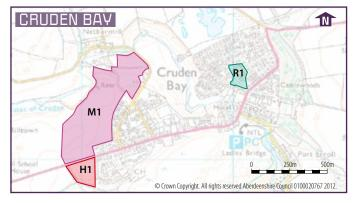


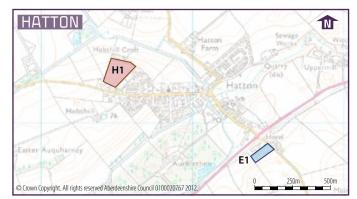


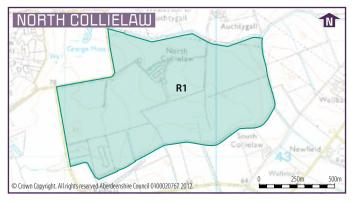


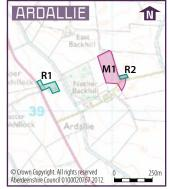
For more detailed site boundaries see the settlement statements published separately.











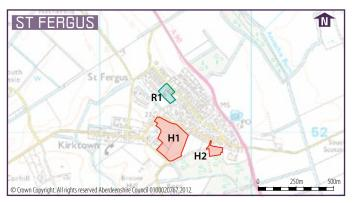
FETTERANGUS

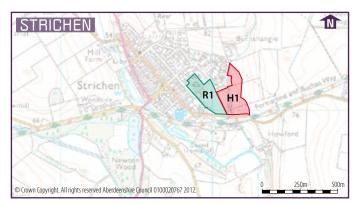
**H**1

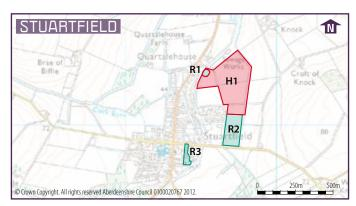
R2

N

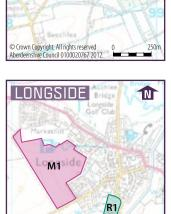












© Grown Copyright. All rights reserved 0 250n Aberdeenshire Council 0100020767 2012.

