# **GARIOCH AREA CENSUS PROFILE 2011**

# Aberdeenshire COUNCIL

#### POPULATION

total population 52,392

i î î î î î î î î î î î î î î î î î

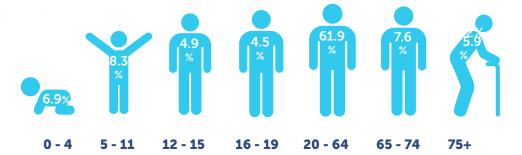




25,841

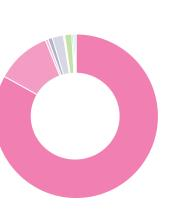
26,551





### **ETHNIC GROUP**

- White: Scottish 83.4%
- White: Other British 10.9%
- White: Irish 0.5%
- White: Gypsy/Traveller 0.1%
- White: Polish 0.8%
- White: Other White 2.1%



- 0.4% Mixed or multiple ethnic groups
- 1.2% Asian, Asian Scottish or Asian British
- 0.2% Caribbean or Black
- 0.4% African
- 0.2% Other ethnic groups

#### LIMITING LONG-TERM HEALTH PROBLEMS (Day-to-Day Activities) \_\_\_



Day-to-day activities limited a lot



Day-to-day activities limited a little



Day-to-day activities not limited

#### HOUSEHOLD COMPOSITION



One person 65+



One person <65



One family all 65+



Couple, no children



Couple, dependent children



Couple, all children non-dependent



Lone parent, dependent children

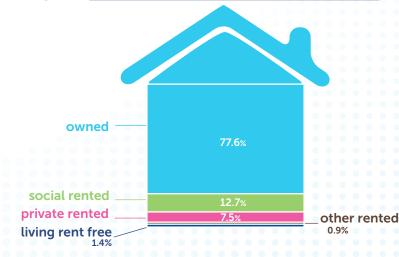


Lone parent, non-dependent children



Other households

#### HOUSEHOLD TENURE

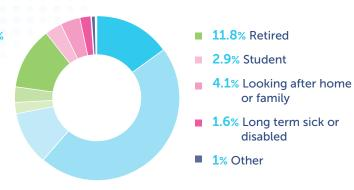


# **GARIOCH AREA CENSUS PROFILE 2011**

#### ECONOMIC ACTIVITY \_\_\_

All people aged 16 to 74 **38,779** 

- Part-time employee 15.5%
- Full-time employee 49%
- Self employed 9.3%
- Unemployed 1.9%
- Full time student 3%



#### OCCUPATION



9.8%

Managers, directors and senior officials



12.3%

Administrative and secretarial occupations



8.1%

Elementary occupations



20.1%

Professional occupations



14.1%

Skilled trades occupations



6.6%

Process, plant and machine operatives



15%

Associate professional and technical occupations



7.3%

Caring, leisure and other service occupations



6.8%

Sales and customer service occupations



All people aged 16 to 74 in employment 29,592

Wholesale and retail trade; repair of motor vehicles and motorcycles	14.5%
	11.6%

Professional, scientific and technical activities 10.6%

Mining and quarrying 9.1%

Education 8.4%

Construction 8.3%

Manufacturing 8.3%

Transport and storage 5.5

Public administration and defence; compulsory social security 4.6%

Accommodation and food service activities 4%

Administrative and support service activities 3

Arts, entertainment and recreation; other service activities

Agriculture, forestry and fishing

Information and communication

Financial and insurance activities

waste management and

Real estate activities

Water supply, sewerage, waste management and remediation activities

Electricity, gas, steam and air conditioning supply



# **GARIOCH AREA CENSUS PROFILE 2011**

# **HIGHEST QUALIFICATION**

All people aged 16 and over 41,874

No qualifications



Level 1 qualifications



Level 2 qualifications



Level 3 qualifications



Level 4 qualifications



**Level 1** = O Grade, Standard Grade or equivalent

Level 2 = Higher, Advanced Higher or equivalent

Level 3 = HNC, HND, SVQ level 4 or equivalent

Level 4 and above = Degree, Masters, PhD or equivalent

#### **METHOD OF TRAVEL TO WORK**

#### ☐ TRANSPORT TO PLACE OF WORK



Work mainly at or

from home

10.1%



Train



Bus, minibus or coach



Taxi or minicab



Driving a car

or van

69.3%



a car or van

Passenger in



Bicycle



Motorcycle,

scooter or moped



6.1%



On foot

Other

#### **CAR OR VAN AVAILABILITY**

#### Number of cars or vans in household:

No cars or vans 10.2%

One car or van



Two cars or vans



Three cars or vans





# ABERDEENSHIRE AREAS CENSUS PROFILE 2011





Aberdeenshire is divided into six administrative reas: Banff & Buchan, Buchan, Formartine, Garioch, Kincardine & Mearns and Marr. The areas consist of groups of three multi-member council wards, with the exception of Garioch which contains four. Results from the 2011 Census have allowed us to look at the various characteristics of these areas.

# **Population**

Population size in the administrative areas varied from 52,400 in Garioch to 37,100 in Marr. Banff & Buchan had a similar population to Marr at 37,300 and the other administrative areas had populations of between 40,500 and 43,000. The male/female ratio was roughly similar in all areas.

#### **Ethnicity**

Aberdeenshire's population was largely composed of white ethnic groups. Amongst the administrative areas Garioch had the lowest percentage in these groups – 97.7%. Marr had

the lowest proportion of people in the 'White: Scottish' group and the highest proportion in the 'White: Other British' group. Banff & Buchan was unusual in having 3% of its population in the 'White: Polish' group and 3% in the 'White: Other white' group, which is likely to contain a high number of people from other EU countries. Buchan had 3.1% in the 'White: Other white' group.

#### **Age Profile**

Garioch was the area with the youngest age profile, with 20.1% of its population aged fifteen or less, compared to an overall Aberdeenshire figure of 18.8%. Banff & Buchan and Buchan had the lowest proportions in this age band, 17.7% and 17.5% respectively. Marr had the oldest population profile with 9.6% of its population being aged 75+. Banff & Buchan had the next highest proportion of people in this age group, 8.3%. The figure for Aberdeenshire was 7.2%. Marr had the greatest proportion of people in very old age groups, as almost 1% of its population was over 90 years old.

#### Health

In Aberdeenshire overall 84.5% of people reported that their day-to-day activities were not limited by any health problems. There was, however, some disparity between the administrative areas with 87.6% of people in Garioch reporting this and only 79.9% in Banff & Buchan (the highest and lowest figures amongst the administrative areas). Opposed to this 9.1% of people in Banff & Buchan and 4.7% of people in Garioch said that their day-to-day activities were limited a lot by health problems.

#### **Employment**

For the total population aged 16 – 74, all administrative areas had employment rates (people falling into the part-time or full-time employee or self employed categories) that were higher than the Scottish rate of 60.5%. They varied from 63.6% in Banff & Buchan to 73.5% in Garioch. Unemployment rates were correspondingly low, varying from 3.5% in Buchan to 1.9% in Garioch. The proportion of people who were self-employed was highest in Marr, at 13.2%, whilst Buchan had the lowest self-employed rate, at 8.9%. Banff & Buchan and Marr had the highest retirement rates of 15.8%, reflecting their older age profiles. Garioch had the smallest proportion of people retired, 11.8%.

#### **Industry**

For Aberdeenshire as a whole the two sectors which employ the most people are 'Wholesale and retail trade, repair of motor vehicles' and 'Human health and social work activities' and this pattern is seen in Formartine, Garioch, Kincardine & Mearns and Marr. However the sector which employs the most people in Banff & Buchan and the second highest number of people in Buchan is 'Manufacturing'. The proportion of people employed in Banff & Buchan is 16.7% which is more than twice the Scottish rate of 8% and substantially above the Aberdeenshire rate of 10.2%. Buchan's employment rate in this sector is not quite so high at 13.9%, but again is noticeably above the Scottish and Aberdeenshire rates.